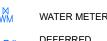




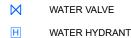
SCALE 1:750



Depicted information subject to approvals and survey. Engineering and Cadastral design are still to be finalised and subject to change. This plan is intended to be indicative only and may not accurately or fully depict the actual or final development at present or in the future It is not, and may not be taken as being, a representation in any respect by LandCorp, Satteriey Property Group Pty Ltd, any seller landowner and or any of their respective officers, employees, agents or advisers or anybody else. Ref: 97504lip-289c Date: 14/06/2023



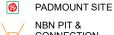
















ROAD LEVEL



SEWER CONNECTION & MANHOLE





FOOTPATH